

Jelgava - city for development



InterRevita

Jelgava today - the 4th largest city in Latvia by population

Total area - 60,3 km²

Distance to Riga - 42 km

Population -59 303 (01.01.2025.)

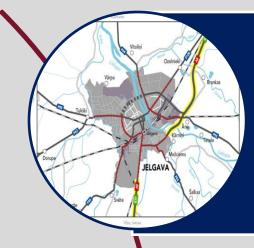
Average unemployment rate – 3,5 % (2024.)

Number of employed inhabitants of Jelgava -33 160, incl. employed in Riga – 11 698

The average monthly gross salary in public sector – 1 621 EUR (in Latvia –1 729 EUR; in Riga – 1 880 EUR)



Territories for industrial development



The advantageous geographical location, intersection of transit roads and railways has contributed to development of Jelgava as an industrial city and one of the most important transit centers of Latvia

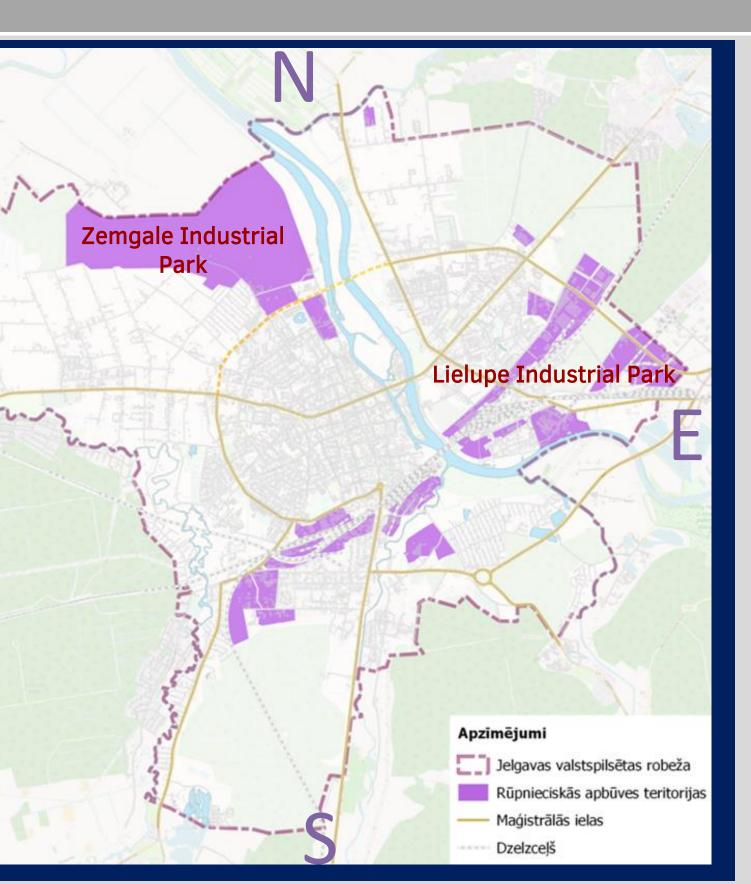


Historically industrial territories have developed along railway lines and main roads, close to rivers



Main tasks for municipality:

- development of road and engineering infrastructure
- ensuring accessibility of energy
- ensuring accessibility of different transport modes





EU funds co-financing for development of industrial territories 2017-2023 (I)

Implemented 5 projects:

length of renovated roads - 4,1 km
length of new roads -1,08 km

Total funding**14 601861 EUR:** - ERDF and state budget funding: 9 244 818 EUR - municipality budget funding: 5 357 043 EUR







EU funds co-financing for development of industrial territories 2024-2027

Planned 6 projects:

- length of planned renovated roads – 7,3 km - length of planned new roads -2,0 km

Total funding EUR: 39 693 451 - EU and state budget funding: 33 084141 EUR - municipality budget funding: 6 609 310 EUR





Development of Zemgale Industrial Park, 2023-2025

Development of ZIP , phase I

- reconstruction of steet sections of Atmodas,
 Slokas, Lapskalnu and Meiju street
- construction of new street section of Atmodas street
- length of renovated roads: 5,7 km

Total funding: 23 968 935,45 EUR

- RF 20 000 000,00 EUR
- municipality budget funding
- 3 968 935,45 EUR

Planned outcome indicators:

- created 82 new jobs;
- non-financial investments
 21 400 000,00 EUR



Development of River Coasts and Islands




Želgava

Castle Island

TALLS SALES



Post Island









The river Lielupe promenade (2009-2011)



Renovation works to improve the environment affected by sugar factory


Result: high-quality public outdoor space in the city of Jelgava - on the right bank of the river Lielupe , in the section from the railway bridge to Rīgas Street



Well-maintained beach 2015



Mītava pedestrian bridge and Jānis Čakste boulevard (2008-2013)



The pedestrian promenade on Jāņa Čakstes Boulevard is created on two levels – the lower one runs along the very edge of the river, with shoreline reinforcements and a pedestrian recreation area with beautiful fountains

The pedestrian bridge "Mītava" connects the city center with Pasta Island. It is the longest pedestrian and bicycle bridge in Latvia (bridge span 152 m/ total 199,9 m). Due to its technical solution, the bridge is considered unique not only in Latvia, but also in Baltics.





Post Island (2011-2019)





View tower in Castle Island (2018)



ĩelgava

Project objective- to organize the flow of visitors and reduce antropogenic load in the nature reserve «Lielupe floodplain meadows» Height of the tower- 19,2 m; picnic area, fence, 3 information stands, Health trail 3,2 km


On the island behind Jelgava Palace there are floodland meadows - a site of Natura 2000 due to the diversity of rare bird and plant species.





Improvement of the Lielupe River banks, phase I (2018)

želgava



The improvement of the Lielupe River banks in Castle Island: strengthening of the bank 170 m length, creating a boat launch, improving the pedestrian zone and building of a parking lot

jelgava

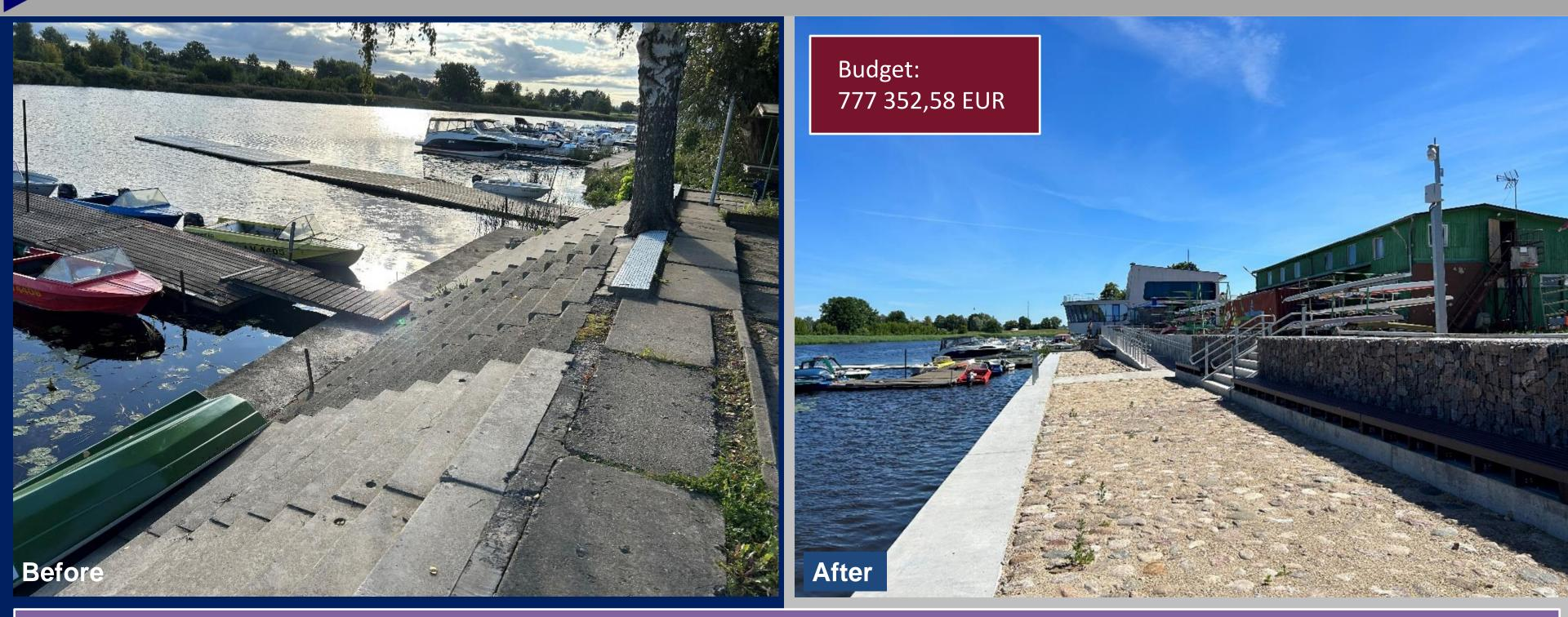
Reconstruction of Castle Island Street (2023-2024)

Castle Island Street reconstructed for approximately 700 m, separate bicycle lanes have been created on the carriageway, which is the first street of this kind in Jelgava, where the bicycle lane is separated on the street carriageway and not by the pedestrian path. As part of the reconstruction of the street, a viewing platform has been built around the big tree in front of the castle, a culvert/bridge has been rebuilt, a children's playground and physical activity area has been created, a recreation area with picnic tables, benches, hammocks, public toilets and showers, water and sewage connection to the city's centralized networks, which was built under the Driksa River and the meadows of the nature reserve, a horse feeding area where horses can stay during floods, a parking lot with camper spaces, and a basketball court.





gave provement of the Lielupe River banks, phase II (2023-2024)



Result: strengthened the Lielupe embankment 67 m, created a new slipway for launching boats, demolished the previous rowing base on the Lielupe bank and created a green area in its place



Water Tourism and Sports Centre (2023-2025)



Water tourism and sports center with a boat slip for approximately 200 boats, which is used daily by the Rowing Department of the Jelgava Children and Youth Sports School. The building has a gym, a gymnastics hall, 10 changing rooms, a medical office, a rowing training/concept hall, a conference hall, coaches' offices and changing rooms, a sauna, toilets, showers, a tourist information point, the administration rooms of the Children and Youth Sports School, a boat repair shop and technical rooms.

NS UDENSTURISMA UN SPORTA BAL





Thanks for the attention!





States Barriston



Instagram @jelgavas_pilseta



Youtube @JelgavaLV